

APPLICATION FORMS





DEVELOPMENT REVIEW APPLICATION

Effective 4/17/19

Please check the appropriate box and refer to supplemental forms for submittal requirements. All fees must be paid at the time of application.									
Administrative Decisions Decisions Requiring a Public Meeting or Hearing Policy Decisions									
						option or Amendment of r Facility Plan <i>(Form Z)</i>	Comprehensive		
☐ Historic Certificate of Appropriateness (Form L)	– Minor	Master De	evelopment Pla	an (Form P1)		option or Amendment of nation <i>(Form L)</i>	Historic		
☐ Alternative Signage Plan (Form P3)		Historic Ce	ertificate of Ap	propriateness – Major	□ Am	endment of IDO Text (F	form Z)		
☐ Minor Amendment to Site Plan (Form	P3) 🗆	Demolition	n Outside of H	PO (Form L)	□ Anr	nexation of Land (Form 2	Z)		
☐ WTF Approval (Form W1)		☐ Historic Design Standards and Guidelines (Form L)				endment to Zoning Map	– EPC (Form Z)		
		Wireless T	Telecommunica	ations Facility Waiver	□ Am	☐ Amendment to Zoning Map – Council (Form Z)			
					Appea	ıls			
					□ Dec	cision by EPC, LC, ZHE	, or City Staff (Form		
APPLICATION INFORMATION									
Applicant: City of Albuquerque, Parks ar	nd Recreation	Departme	nt, Open Spac	e Division	Ph	one: 505-768-5363			
Address: 1801 4th St NW					En	nail: csomerfeldt@cab	q.gov		
City: Albuquerque				State: New Mexico	Zip	Zip: 87102			
Professional/Agent (if any):					Ph	Phone:			
Address:					En	Email:			
City:		State:			Zip):			
Proprietary Interest in Site:				List all owners:					
BRIEF DESCRIPTION OF REQUEST									
Site Plan - EPC for Extraordinary Facility pursuant to 14-16-2-5(F)(3)(b) and 14-16-6-6(J).									
SITE INFORMATION (Accuracy of the	existing lega	l descripti	on is crucial!	Attach a separate sheet it	necess	ary.)			
Lot or Tract No.: TRACT A-1-B				Block:	Ur	it:			
Subdivision/Addition: CANDELARIA FA	ARM AREA			MRGCD Map No.:	UF	PC Code: UPC: 10120	6049346010810		
Zone Atlas Page(s): G-13-Z		Existing 2	Zoning: NR-P0	O-B	Pr	oposed Zoning: N/A			
# of Existing Lots: N/A		# of Prop	osed Lots:	N/A	То	tal Area of Site (acres):	6.93 Acres		
LOCATION OF PROPERTY BY STREET	тѕ	-			-				
Site Address/Street: Rio Grande Blvd	NW	Between:	Candelaria R	d NW	and: (Cherokee Rd NW			
CASE HISTORY (List any current or pr	ior project a	nd case กเ	umber(s) that	may be relevant to your r	equest.)				
Signature: Changle Sommalelet	/_				Da	te: 06-06-2022			
Printed Name: Cheryl Somerfeldt					X	Applicant or Agent			
FOR OFFICIAL USE ONLY									
Case Numbers	Action		Fees	Case Numbers		Action	Fees		
Meeting/Hearing Date:					Fe	e Total:			
Staff Signature: Date: Project #									

FORM P1: SITE PLAN - EPC

Please refer to the EPC hearing schedule for public hearing dates and deadlines. Your attendance is rec	quired.
---	---------

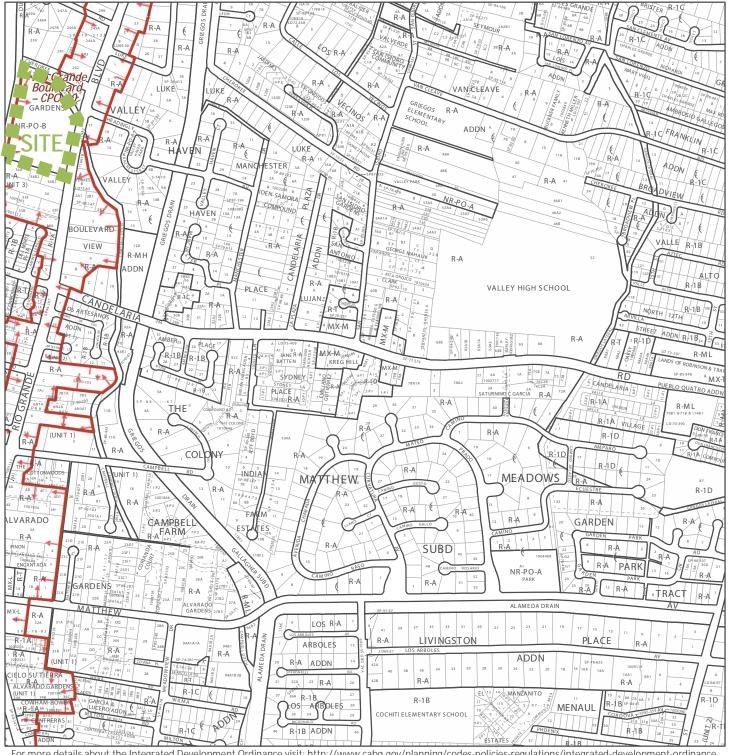
- SITE PLAN EPC

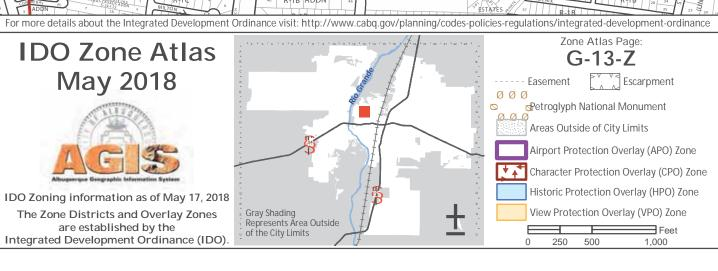
 □ MASTER DEVELOPMENT PLAN

 □ MAJOR AMENDMENT TO SITE PLAN EPC OR MASTER DEVELOPMENT PLAN
 - EXTENSION OF SITE PLAN EPC OR MASTER DEVELOPMENT PLAN
 - ____if yes, indicate language: _____if
 - X A Single PDF file of the complete application including all documents being submitted must be emailed to PLNDRS@cabq.gov prior to making a submittal. Zipped files or those over 9 MB cannot be delivered via email, in which case the PDF must be provided on a CD. PDF shall be organized with the Development Review Application and this Form P1 at the front followed by the remaining documents in the order provided on this form.
 - X Zone Atlas map with the entire site clearly outlined and labeled
 - n/a Letter of authorization from the property owner if application is submitted by an agent
 - X Sites 5 acres or greater: Archaeological Certificate in accordance with IDO Section 14-16-6-5(A)
 - X Signed Traffic Impact Study (TIS) Form
 - X Justification letter describing, explaining, and justifying the request per the criteria in IDO Sections 14-16-6-6(J)(3) or 14-16-6-6(F)(3), as applicable
 - n/a Explanation of requested deviations, if any, in accordance with IDO Section 14-16-6-4(P)
- # 22-141 Proof of Pre-Application Meeting with City staff per IDO Section 14-16-6-4(B)
 - X Proof of Neighborhood Meeting per IDO Section 14-16-6-4(C)
 - X Office of Neighborhood Coordination neighborhood meeting inquiry response
 - X Proof of email with read receipt OR Certified Letter offering meeting to applicable associations
 - __Completed neighborhood meeting request form(s)
 - X If a meeting was requested/held, copy of sign-in sheet and meeting notes
 - X Sign Posting Agreement
 - X Required notices with content per IDO Section 14-16-6-4(K)(1)
 - X Required notices with content per IDO Section 14-16-6-4(K)(1) (not required for extension)
 - X Office of Neighborhood Coordination notice inquiry response
 - X Copy of notification letter, completed notification form(s), proof of additional information provided in accordance with IDO Section 6-4(K)(1)(b), and proof of first-class mailing to affected Neighborhood Association representatives.
 - X Proof of emailed notice to affected Neighborhood Association representatives
 - X_Buffer map and list of property owners within 100 feet (excluding public rights-of-way) provided by Planning Department or created by applicant, copy of notifying letter, completed notification forms(s), proof of additional information provided in accordance with IDO Section 6-4(K)(1)(b), and proof of first-class mailing
 - X Completed Site Plan Checklist
 - X Scaled Site Plan or Master Development Plan and related drawings
 - Master Development Plans should include general building and parking locations, as well as design requirements for buildings, landscaping, lighting, and signage.
 - n/a Copy of the original approved Site Plan or Master Development Plan (for amendments only)
 - X_ Site Plan or Master Development Plan
 - X Sensitive Lands Site Analysis for new site design in accordance with IDO Section 5-2(C)
 - n/a Completed Site & Building Design Considerations Form in accordance with IDO Section 5-2(D) for all commercial and multifamily site plans except if the development is industrial or the multifamily is less than 25 units.
 - n/a Landfill disclosure statement per IDO Section 14-16-5-2(G) if site is within a designated landfill buffer zone
 - ☐ VARIANCE EPC
 - In addition to the above requirements for the Site Plan EPC or Master Development Plan the proposed variance request is related to, please describe, explain, and justify the variance per the criteria in IDO Section 14-16-6-6(N)(3).

Note: Any variance request from IDO Standards in Sections 14-16-5-3 (Access and Connectivity), 14-16-5-4 (Subdivision of Land), 14-16-5-5 (Parking and Loading), or DPM standards shall only be granted by the DRB per IDO Section 14-16-6-6(L) See Form V.

I, the applicant or agent, acknowledge that if any required information is not submitted with this application, the application will not be scheduled for a public meeting or hearing, if required, or otherwise processed until it is complete.					
Signature: Church Soundeld		Date: 06-08-2022			
Printed Name: Cheryl Somerfeldt, Parks and Recreation De	partment				
FOR OFFICIAL USE ONLY					
Case Numbers:	Project Number:	18/			
		E (Trans)			
		1700			
Staff Signature:					
Date:					





FORM P3: ADMINISTRATIVE DECISIONS AND MINOR AMENDMENTS

A single PDF file of the complete application including all plans and documents being submitted must be emailed to PLNDRS@cabq.gov prior to making a submittal. Zipped files or those over 9 MB cannot be delivered via email, in which case the PDF must be provided to City Staff using other on-line resources such as Dropbox or FTP.

	 INFORMATION REQUIRED FOR ALL ADMINISTRATIVE DECISIONS OR AMENDMENTS Letter of authorization from the property owner if application is submitted by an agent Zone Atlas map with the entire site clearly outlined and label
X	ARCHEOLOGICAL CERTIFICATE X Archaeological Compliance Documentation Form with property information section completed X Only the information above is required unless the City Archaeologist determines that the application does not qualify for a Certificate of No Effect, in which case a treatment plan prepared by a qualified archaeologist that adequately mitigates any archeological impacts of the proposed development must be submitted and reviewed for a Certificate of Approval per the criteria in IDO Section 14-16-6-5(A)(3)(b)
	MINOR AMENDMENT TO SITE PLAN – ADMIN, EPC, or DRB Justification letter describing, explaining, and justifying the request per the criteria in IDO Section 14-16-6-4(Y)(2) The approved Site Plan being amended Copy of the Official Notice of Decision associated with the prior approval The proposed Site Plan, with changes circled and noted Refer to the Site Plan Checklist for information needed on the proposed Site Plan. Completed Site & Building Design Considerations Form in accordance with IDO Section 5-2(D) for new commercial and multifamily development except if the development is industrial or the multifamily is less than 25 units
	Minor Amendments must be within the thresholds established in IDO TABLE 6-4-4. Any amendment beyond these thresholds is considered a Major Amendment and must be processed through the original decision-making body for the request.
	MINOR AMENDMENT TO SITE DEVELOPMENT PLAN APPROVED PRIOR TO THE EFFECTIVE DATE OF THE IDO Justification letter describing, explaining, and justifying the request per the criteria in IDO Section 14-16-6-4(Z)(1)(a) The approved Site Development Plan being amended Copy of the Official Notice of Decision associated with the prior approval The proposed Site Development Plan, with changes circled and noted Refer to the Site Plan Checklist for information needed on the proposed Site Plan. Completed Site & Building Design Considerations Form in accordance with IDO Section 5-2(D) for new commercial and multifamily development except if the development is industrial or the multifamily is less than 25 units
	Minor Amendments must be within the thresholds established in IDO TABLE 6-4-4. Any amendment beyond these thresholds is considered a Major Amendment and must be processed through the original decision-making body for the request.
	ACCELERATED EXPIRATION SITE PLAN Justification letter describing, explaining, and justifying the request per the criteria in IDO Section 14-16-6-4(X)(2)(c) Site Plan to be Expired
	ALTERNATIVE SIGNAGE PLAN Proposed Alternative Signage Plan compliant with IDO Section 14-16-5-12(F)(5) Justification letter describing, explaining, and justifying the request per the criteria in IDO Section 14-16-6-5(C)(3)(b) Required notices with content per IDO Section 14-16-6-4(K) Office of Neighborhood Coordination notice inquiry response and proof of emailed notice to affected Neighborhood Association representatives Sign Posting Agreement
	ALTERNATIVE LANDSCAPE PLAN
	 Justification letter describing, explaining, and justifying the request per the criteria in IDO Section 14-16-5-6(C)(16) Landscape Plan



Tim Keller, Mayor Sarita Nair, CAO

City of Albuquerque

P.O. Box 1293 Albuquerque, NM 87103 Planning Department

_ zreia. interim Director

DATE:	June 7, 2022			

SUBJECT: Albuquerque Archaeological Ordinance - Compliance Documentation

Case Number(s): 2020-004639

Agent: Parks and Recreation, Open Space

Applicant: City of Albuquerque

Legal Description: See description in notification of decision

Zoning: R-A to north, east, and south, R-T R-ML also to south

. creage:

Zone Atlas Page(s): G-12-Z and F-12-Z

CERTIFICATE OF NO EFFECT:	res	180
CERTIFICATE OF APPROVAL.	Ves	VN

SUPPORTING DOCUMENTATION:

Historic Google Earth Images, NMCRIS records

SITE VISIT: N/A

RECOMMENDATIONS:

This project is an amendment to an existing facility plan and will have no direct effect to any cultural resources. Previous surveys in the area have included NMCRIS 60989 and several small surveys near the visitors center.

CERTIFICATE OF NO EFFECT ISSUED-under 6-5(A) (3)(a) criterion 1 "an archaeological investigation has been conducted..."

SUBMITTED BY:

SUBMITTED TO:

Planning, Development Services

Douglas H. M. Boggess, MA, RPA Date

Senior Principal Investigator

Lone Mountain Archaeological Services. Inc.



City of Albuquerque

Planning Department
Development Review Services Division

$Traffic\ Scoping\ Form\ {\tiny (REV\ 07/2019)}$

Candelaria Nature Preserve		
Project Title: Resource Management Plan	_ Building Permit #:	Hydrology File #:
Project Title: Resource Management Plan F-12-Z and Zone Atlas Page: G-12-Z DRB#:	EPC#:	Work Order#:
Legal Description: (see attached)		
City Address: 2901 Candelaria Rd NW		
	ecreation Department Open S	pace Division ontact: Colleen Langan-McRober
Address: 1801 North 4th St NW		The company hauta@acha aay
Phone#: 505.768.5363 cell: 619-573-5324	_ Fax#:	E-mail: cincroberts@cabq.gov jlewis@cabq.gov
Development Information		csomerfeldt@cabq.gov
Build out/Implementation Year: N/A		Current/Proposed Zoning: NR-PO-B
Project Type: New: () Change of Use: ()	Same Use/Unchanged: (X)	Same Use/Increased Activity: ()
Proposed Use (mark all that apply): Residenti	al: () Office: () Retail:	() Mixed-Use: ()
Habitat restoration, recreational activities, and of the maximum number of program participants may be made if there is sufficient staffing available experience. There should be a maximum of thre fieldtrip and have enough staff and adult supervious and Hours of Operation (if known): _dayl	allowed at one time is general able to divide into small ground events per week. School grision to manage the group we	ps and ensure a quality educational roups should be limited to 60 students per
Facility		
Building Size (sq. ft.): no new building		
Number of Residential Units: none		
Number of Commercial Units: none		
<u> Fraffic Considerations</u>		
Expected Number of Daily Visitors/Patrons (if I	known):*_Small groups of 24 Organized group t	4 individuals, larger student field trips ~60 person rips with limited number of vehicles
Expected Number of Employees (if known):*		<u>. </u>
Expected Number of Delivery Trucks/Buses per		
Driveway(s) Located on: Street Name 2901 Candel	aria Rd. NW	
Adjacent Roadway(s) Posted Speed: Street Name	Candelaria Rd.	Posted Speed 25 MPH
Street Name		Posted Speed

^{*} If these values are not known, assumptions will be made by City staff. Depending on the assumptions, a full TIS may be required

Roadway Information (to be complet	ed by City of Albuquerque staff)
Comprehensive Plan Corridor Designation/	Functional Classification: Local Urban
Comprehensive Plan Center Designation:_	None
Jurisdiction of roadway (NMDOT, City, Co	ounty):
	Low Volume-to-Capacity Ratio: low
Adjacent Transit Service(s):	Nearest Transit Stop(s):Rio Grande Blvd.
Current/Proposed Bicycle Infrastructure: _	Existing bike lanes
TIS Determination	
Note: Changes made to development proportion.	osals / assumptions, from the information provided above, will result in a new
Traffic Impact Study (TIS) Required: Ye	es [] No Borderline []
Thresholds Met? Yes [] No	
Mitigating Reasons for Not Requiring TIS:	Previously Studied: []
Notes:	
MPN-P.E.	10/23/2020
TRAFFIC ENGINEER	DATE

Submittal

The Scoping Form must be submitted as part of any building permit application. See the Development Process Manual Chapter 7.4 for additional information.

Submit by email to plndrs@cabq.gov and to the City Traffic Engineer. Call 924-3991 for information.

Site Plan Checklist

Site plan, building size in sq. ft. (show new, existing, remodel), to include the following items as applicable:

- 1. Access -- location and width of driveways
- 2. Sidewalks
- 3. Bike Lanes (check for designated bike routes, long range bikeway system) (check MRCOG Bikeways and Trails in the 2040 MTP map)
- 4. Location of nearby multi-use trails, if applicable (check MRCOG Bikeways and Trails in the 2040 MTP map)
- 5. Location of nearby transit stops, transit stop amenities (eg. bench, shelter)
- 6. Adjacent roadway(s) configuration (number of lanes, lane widths, turn bays, medians, etc.)
- 7. Distance from access point(s) to nearest adjacent driveways/intersections



JUSTIFICATION LETTER



June 08, 2022

City of Albuquerque Parks and Recreation Department, Open Space Division

Environmental Planning Commission (EPC) City of Albuquerque 600 Second Street NW Albuquerque, NM 87102

This is a request to the Environmental Planning Commission (EPC) to review a Site Plan – EPC for an Extraordinary Facility for the Rio Grande Tree Nursery Tract at the Candelaria Nature Preserve (CNP), addressed 3301 Rio Grande Blvd NW.

Project Background

The City of Albuquerque Open Space Division was the recipient of the purchase of the 167 acre CNP in 1977, and has since operated and maintained the entire area including the Rio Grande Nature Center State Park as a part of a network of open spaces that:

- Preserves and protects natural features and cultural resources,
- Creates a sense of place for residents and visitors,
- Provides educational and recreational opportunities, and;
- Contributes to a network of Rio Grande migratory bird refuges along the Rio Grande.

The CNP required a Resource Management Plan (RMP); and on January 21, 2021, the EPC voted to forward a recommendation of approval of the RMP (Project #2020-004639/RZ-2020-00036–Amendment to Facility Plan) to City Council. Subsequent to City Council approval, the Open Space Division with the assistance of the design consultant, MRWM, is developing the approximately 6.5 acre Rio Grande Tree Nursery Tract as intended. The CNP RMP identified the Rio Grande Tree Nursery Tract as a preferred location for public access to the preserve. Through this Site Plan – EPC, the Open Space Division requests to develop an education center with accessible connections, interpretive signage, and parking; along with horticultural and propagation uses.

Formerly, the property served as a tree nursery and green waste storage. The tree nursery will remain, but there will no longer be material storage on the property. The Duranes Lateral, a popular place for neighborhood residents to walk, runs along the west border of the property, and the Campbell Ditch traces the north boundary of the parcel.



6-6(J)(3) Review and Decision Criteria

6-6(J)(3)(a) The Site Plan is consistent with the ABC Comp Plan, as amended.

The Site Plan is consistent with the ABC Comp Plan as it furthers the following policies:

GOAL 4.1 Character: Enhance, protect, and preserve distinct communities.

POLICY 4.1.5 Natural Resources: Encourage high-quality development and redevelopment that responds appropriately to the natural setting and ecosystem functions.

Applicant Response: The proposed Site Plan incorporates the natural setting and ecosystem functions throughout the design in order to provide opportunities for public interaction with natural resources through wildlife viewing and interactive signage.

GOAL 4.2 Process: Engage communities to identify and plan for their distinct character and needs.

POLICY 4.2.2Community Engagement: Facilitate meaningful engagement opportunities and respectful interactions in order to identify and address the needs of all residents.

Applicant Response: In addition to monthly hikes on-site, the Open Space Division and MRWM held public meetings to review the project on February 3rd, March 30th, and May 4th, of 2022. Property owners and Neighborhood Associations received notice of the latter meeting as required by the IDO in preparation for this EPC hearing. MRWM created several conceptual designs and surveyed public comments; and the subject Site Plan reflects this community engagement.

GOAL 5.3 Efficient Development Patterns: Promote development patterns that maximize the utility of existing infrastructure and public facilities and the efficient use of land to support the public good.

POLICY 5.3.4 Conservation Development: Encourage conservation development to promote private open space and preserve natural landscape, agricultural lands, and other features of the natural environment to encourage development that is sensitive to the open, natural character of the area and the geological and cultural conditions.

Applicant Response: The proposed Site Plan promotes preservation of the natural landscape and agricultural lands by protecting the property for access and education of natural systems in perpetuity rather than development for other uses of higher intensity. The tree nursery will continue operation thereby preserving its agricultural



historical significance. The Site Plan provides an Arboretum and tree field, which will potentially research climate ready and food-producing trees. The Site Plan also provides seed sourcing fields for meadow and restoration purposes.

GOAL 10.1 Facilities & Access: Provide parks, Open Space and recreation facilities that meet the need of all residents and use natural resources responsibly.

POLICY 10.1. 1: Distribution: Improve the community's access to recreational opportunities by balancing the City and County's parks and Open Space system within the built environment.

Applicant Response: The proposed Site Plan allows for preservation of existing Open Space lands and conversion from farming to natural habitat in certain areas, therefore allowing for additional natural habitat within the existing built environment of the North Valley neighborhood.

POLICY 10.1.2: Universal Design: Plan, design program, and maintain parks, Open Space, and recreation facilities for use by people of all age groups and physical abilities.

A) Design and maintain landscaping and park features appropriate to the location, function, public expectation, and intensity of use.

Applicant Response: The proposed Site Plan includes recreation facilities for people of all age groups and physical abilities by providing accessible pathways to educational features. Proposed natural elements will benefit wildlife for the purposes of nature study and wildlife viewing, recreational activities, and educational outreach.

POLICY 10.1.4: Water Conservation: Employ low-water use and reclamation strategies to conserve water.

B) Integrate irrigation, water conservation, drainage, and flood control functions within parks and Open Spaces with ecological preservation and recreational purpose.

Applicant Response: Water efficiency will continue to be a priority in managing the Rio Grande Nursery Tract as a part of the entire CNP. It is critical to the success of the CNP to keep MRGCD ditches in good working condition and this Site Plan will provide access for proper maintenance.

GOAL 10.3 Open Space: Protect the integrity and quality of the region's natural features and environmental assets and provide opportunities for outdoor recreation and education.

POLICY 10.3.2: Preservation: Identify and manage sensitive lands within the Open Space network to protect their ecological functions.

A) Manage public access to best protect natural resources.



B) Ensure that development within Open Space is compatible with its preservation purpose.

Applicant Response: The proposed Site Plan identifies appropriate outdoor recreation activities for the CNP, as well as plans for reasonable public access consistent with the objective of preserving wildlife. The Rio Grande Tree Nursery Tract provides a space where the City's Parks and Recreation Department plants new tree species to evaluate their success rate for other parks, which preserves its historical usage. In addition, the Site Plan ensures the preservation of natural resources on the remainder of the property for the access, education, and enjoyment of the public.

POLICY 10.3.3: Use: Provide low-impact recreational and educational opportunities consistent with the carrying capacity of the Open Space resources.

Applicant Response: The proposed Site Plan will provide low impact recreational and educational opportunities within Major Public Opens Space. A pedestrian bridge over the Duranes Lateral wildlife viewing areas will provide an accessible connection to the CNP North Tract.

GOAL 11.1 Traditional, Rural and Agricultural Heritage.

POLICY 11.1 Acequia Preservation: Support efforts to protect and preserve the acequia system for agricultural and low-impact recreation purposes and strengthen connections with adjacent neighborhoods and development.

Applicant Response: The Site Plan incorporates part of the historic acequia system and intends to preserve and maintain low-impact recreation activity surrounding the system as well as respecting the adjacent neighborhoods that rely on the system. The Site Plan also proposes interpretive guided educational programs that may include acequia systems and water monitoring.

GOAL 11.3 Cultural Landscapes: Protect, reuse, and/or enhance significant cultural landscapes as important contributors to our heritage and rich and complex identities.

POLICY 11.3.1 Natural and Cultural Features: Preserve and enhance the natural and cultural characteristics and features that contribute to the distinct identity of communities, neighborhoods, and cultural landscapes.

Applicant Response: The Site Plan preserves and enhances the natural and cultural characteristics and features of the CNP cultural landscape, which has a long entrenched natural and human history surrounding the Rio Grande and its historic relationship to farming and acequia irrigation in the region.



GOAL 12.1 Infrastructure Plan, coordinate, and provide for efficient, equitable, and environmentally sound infrastructure to support existing communities and the Comp Plan's vision for future growth.

POLICY 12.1.5Irrigation System: Coordinate with MRGCD and other stakeholders to protect the irrigation system.

Applicant Response: Please refer to POLICY 10.1.4 above.

GOAL 12.3 Public Services Plan, coordinate, and provide efficient, equitable, and environmentally sound services to best serve residents and protect their health, safety, and well-being.

POLICY 12.3.8 Education: Complement programming provided by educational institutions to expand educational opportunities for residents in all cultural, age, economic, and educational groups.

Applicant Response: Guided programs will be led year-round by OSD staff, RGNCSP, community partners and trained volunteers. The flexible open space will accommodate small groups in various engagement opportunities. Hands-on activities will be offered that use scientific techniques to engage the public and assist with monitoring plants and wildlife at the property. Demonstrations and workshops to support research, restoration and operations of the Rio Grande Tree Nursery and CNP will be provided in an open-air education center. To accommodate small groups, the plans include areas with shade, seating, and interpretive signage. Pedestrian pathways connect gathering areas, horticultural use areas and site entries.

GOAL 13.2 Water Supply & Quality Protect and conserve our region's limited water supply to benefit the range of uses that will keep our community and ecosystem healthy.

POLICY 13.2.2Water Conservation: Foster the efficient management and use of water in development and infrastructure.

Applicant Response: Please refer to POLICY 10.1.4 above.

GOAL 13.4 Natural Resources: Protect, conserve, and enhance natural resources, habitat, and ecosystems.

Applicant Response: The Site Plan intends to protect, conserve, and enhance natural resources, habitat, and ecosystems by increasing habitat types on previously farmed lands, which will improve local and migratory wildlife and native plants interconnections.



6-6(J)(3)(b) The Site Plan is consistent with any applicable terms and conditions in any previously approved NR-SU or PD zoning covering the subject property and any related development agreements and/or regulations.

Applicant Response: The subject site is part of the SU-1 for Nature Study Center & Nature Preserve in the Open Space / Recreation / Agricultural Category of which the Site Plan is consistent. The Open Space Division was unable to locate a previously approved Site Plan. Historical documents are attached to this application. (Posse Case Tracking PR-2020-004639)

6-6(J)(3)(c) The Site Plan complies with all applicable provisions of this IDO, the DPM, other adopted City regulations, and any terms and conditions specifically applied to development of the property in a prior permit or approval affecting the property.

Applicant Response: The subject site is within an Area of Consistency designated by the ABC Comprehensive Plan. The subject site is zoned NR-PO-B and IN the Rio Grande Boulevard Character Protection Overlay Zone – CPO-11 designated by the Integrated Development Ordinance (IDO). The subject site is governed by the Candelaria Nature Preserve (CNP) Resource Management Plan (RMP). The Site Plan complies with the ABC Comp Plan, IDO, DPM, and governing RMP.

6-6(J)(3)(d) The City's existing infrastructure and public improvements, including but not limited to its street, trail, drainage, and sidewalk systems, have adequate capacity to serve the proposed development, and any burdens on those systems have been mitigated to the maximum extent practicable.

Applicant Response: Additional traffic is not expected above existing usage. The proposed parking lot is for approximately thirty automobiles including paved accessible spaces.

6-6(J)(3)(e) The application mitigates any significant adverse impacts on the project site and the surrounding area to the maximum extent practicable.

Applicant Response: The Site Plan application mitigates adverse impacts. There will be no-idle parking for school buses. The Site Plan will provide screened and secured operations yard for equipment & materials, perimeter berms with vegetative screening, and time-locked vehicle and pedestrian gates.

6-6(J)(3)(f) If the subject property is within an approved Master Development Plan, the Site Plan meets any relevant standards in the Master Development Plan in addition to any standards applicable in the zone district the subject property is in.



Applicant Response: The subject property is not within the approved Candelaria Nature Preserve (CNP) Resource Management Plan (RMP), and the Site Plan meets any relevant standards within the CNP RMP.

6-6(J)(3)(g) If a cumulative impact analysis is required in the Railroad and Spur Small Area pursuant to Subsections 14-16-5-2(F) (Cumulative Impacts) and 14-16-6-4(H) (Cumulative Impacts Analysis Requirements), the Site Plan incorporates mitigation for all identified cumulative impacts. The proposed development will not create material adverse impacts on water quality or other land in the surrounding area through increases in traffic congestion, parking congestion, noise, vibration, light spillover, or other nuisances without sufficient mitigation or civic or environmental benefits that outweigh the expected impacts.

Applicant Response: The subject project is not located in the Railroad and Spur Small Area.

The City of Albuquerque Parks and Recreation Department Open Space Division respectfully requests approval for this thoughtfully developed Site Plan for the subject Candelaria Nature Preserve (CNP) Rio Grande Tree Nursery Tract.

Sincerely, City of Albuquerque Parks and Recreation Department Open Space Division



PRE-APPLICATION TEAM MEETING (PRT) # 22-141

From: Planning PRT
To: Somerfeldt, Cheryl

Cc: <u>Langan-McRoberts, Colleen; Keffer, Tricia M.</u>

Subject: RE: PRT request

Date: Tuesday, May 10, 2022 4:03:58 PM

Attachments: <u>image003.png</u>

Cheryl,

Your application has been received. We have had an influx of request therefore your application will be submitted on Wednesday, May 25, 2022 after 12:00 PM.

At this time there are no in person consultations taking place, the team will review your application on the date noted and provide note/comments in regards to your request.

Once the team has finalized the application they will then email the completed packet.

Your PRT Request # 22-141

Thank you,



Planning Pre-Application Review Team PRT Office email planningprt cabg gov

From: Somerfeldt, Cheryl <csomerfeldt@cabq.gov>

Sent: Wednesday, May 4, 2022 4:00 PM **To:** Planning PRT <PlanningPRT@cabg.gov>

Cc: Langan-McRoberts, Colleen <cmcroberts@cabq.gov>; Keffer, Tricia M. <tkeffer@cabq.gov>

Subject: PRT request

Hello,

The Open Space Division of the Parks and Recreation Department submits the attached documents to schedule a PRT for an EPC application for a 'Site Plan–EPC for an Extraordinary Facility'. The Open Space Division is currently proceeding with the public involvement process and developing the Site Plan in order to submit the EPC application on June 9, 2022 for the July 21, 2022 EPC hearing.

Thank you!



CHER L SOMERFELDT

senior planner
o 5 5 6 5363
e csomerfeldt cabq gov
cab .gov par sand recreation



PUBLIC INVOLVEMENT

From: To: Subject:

Somerfeldt, Cheryl 2901 CANDELARIA RD NW Public Notice Inquiry Sheet Submission Thursday, April 21, 2022 10:58:35 AM

Dear Applicant:

Please find the neighborhood contact information listed below. Please make certain to read the information further down in this e-mail as it will help answer other questions you may have

Association Name	First	Last Name	Email	Address Line 1	City	State	Zip	Mobile	Phone
	Name							Phone	
Alvarado Gardens NA	Diana	Hunt	president@alvaradoneighborhood.com	2820 Candelaria Road NW	Albuquerque	NM	87107		5053635913
Alvarado Gardens NA	Jill	Schneider	jillson66@comcast.net	2610 Veranda Road NW	Albuquerque	NM	87107	5052505840	
North Valley Coalition	Peggy	Norton	peggynorton@yahoo.com	P.O. Box 70232	Albuquerque	NM	87197	5058509293	5053459567
North Valley Coalition	Doyle	Kimbrough	newmexmba@aol.com	2327 Campbell Road NW	Albuquerque	NM	87104	5052490938	5053441364
Rio Grande Boulevard NA	Eleanor	Walther	eawalth@comcast.net	2212 Camino De Los Artesanos NW	Albuquerque	NM	87107	5053854570	5053421820
Rio Grande Boulevard NA	Doyle	Kimbrough	newmexmba@aol.com	2327 Campbell Road NW	Albuquerque	NM	87104	5052490938	5053441364

PLEASE NOTE: The ONC does not have any jurisdiction over any other aspect of your application beyond this neighborhood contact information. We can't answer questions about sign postings, pre-construction meetings, permit status, site plans, buffers, or project plans, so we encourage you to contact the Planning Department at: 505-924-3857 Option #1, e-mail: devhelp@cabq.gov, or visit: https://www.cabq.gov/planning/online-planning-permitting-applications with those types of questions.

You will need to e-mail each of the listed contacts and let them know that you are applying for an approval from the Planning Department for your project. Please use this online link to find the $required forms you will need to submit. \\ \underline{https://www.cabq.gov/planning/urban-design-development/public-notice}. \\ The Checklist form you need for notifying neighborhood associations can be a full form to the contract of the contract$ found here: https://documents.caba.gov/planning/online-forms/Public/Notice/CABO-Official_public_notice_form-2019.pdf. The Administrative Decision form you need for notifying neighborhood associations can be found here: https://documents.cabg.gov/planning/online-forms/PublicNotice/Emailed-Notice-Administrative-Print&Fill.pdf

Once you have e-mailed the listed contacts in each neighborhood, you will need to attach a copy of those e-mails AND a copy of this e-mail from the ONC to your application and submit it to the Planning Department for approval.

If your application requires you to offer a neighborhood meeting, you can click on this link to find required forms to use in your e-mail to the neighborhood association(s): $\underline{http://www.cabq.gov/planning/urban-design-development/neighborhood-meeting-requirement-in-the-integrated-development-ordinance and the results of the re$

If your application requires a pre-application or pre-construction meeting, please plan on utilizing virtual platforms to the greatest extent possible and adhere to all current Public Health Orders and recommendations. The health and safety of the community is paramount.

If you have questions about what type of notification is required for your particular project or meetings that might be required, please click on the link below to see a table of different types of projects and what notification is required for each:

https://ido.abc-zone.com/integrated-development-ordinance-ido?document=1&outline-name=6-1%20Procedures%20Summary%20Table



Dalaina L. Carmona

Senior Administrative Assistant Office of Neighborhood Coordination Council Services Department 1 Civic Plaza NW, Suite 9087, 9th Floor Albuquerque, NM 87102 505-768-3334

dlcarmona@cabq.gov or ONC@cabq.gov Website: www.cabq.gov/neighborhoods



Confidentiality Notice: This e-mail, including all attachments is for the sole use of the intended recipient(s) and may contain confidential and privileged information. Any unauthorized review, use, disclosure or distribution is prohibited unless specifically provided under the New Mexico Inspection of Public Records Act. If you are not the intended recipient, please contact the sender and destroy all copies of this message.

From: we bmaster = cabq.gov@mailgun.org < webmaster = cabq.gov@mailgun.org > On Behalf Of webmaster@cabq.gov@mailgun.org > On Behalf Of webmaster@cabq.gov@cabq.gov@cabq.gov@cabq.gov@cabq.gov@cabq.gov@cabq.gov@cabq.gov@cabq.gov@cabq.gov@cabq.gov@cabq.gov@cabq.gov@cabq.gov@cabq.gov@cabq.gov@cabq.gov@cabq.gov@cabq.gov@cabSent: Thursday, April 21, 2022 9:51 AM

To: Somerfeldt, Cheryl <csomerfeldt@cabq.gov> Cc: Office of Neighborhood Coordination <onc@cabq.gov>

[EXTERNAL] Forward to phishing@cabq.gov and delete if an email causes any concern.

Public Notice Inquiry For:

Environmental Planning Commission

Subject: Public Notice Inquiry Sheet Submission

If you selected "Other" in the question above, please describe what you are seeking a Public Notice Inquiry for below: Contact Name

Cheryl Somerfeldt Telephone Number 505-768-5363

Email Address

csomerfeldt@cabq.gov

Company Name

```
City of Albuquerque
Company Address
1801 4th St NW
City
Albuquerque
State
NM
ZIP
87102
Legal description of the subject site for this project:
TRACT A-1-B REVISED PLAT OF TRACTS A-1 A-2 B-1 & B-2 CANDELARIA FARM AREA BEING LANDS OF CREDIT CORP & ALL FAITHS RECEIVING HONIE INC) CONT 30.1782AC
Physical address of subject site:
2901 CANDELARIA RD NW
Subject site cross streets:
SW of Rio Grande Bivd NW and Cherokee Rd NW
Other subject site identifiers:
This site is located on the following zone atlas page:
G-13-Z
Captcha
X
```

From: Somerfeldt, Cheryl

To: <u>president al aradoneighborhood.com Peggy Norton ne me mba aol.com ELEAN R WALT ER</u>

ne me mba aol.com illson comcast.net

c: <u>Langan McRoberts, Colleen</u> <u>effer, Tricia M.</u> <u>Simon, Da id</u> .

Subject: Neighborhood Association Public Notice for the Rio rande Tree Nursery Tract TNT EPC Site Plan public hearing

Date: Thursday, April 21, 2022 5:19:00 PM

Attachments: Rio rande Tree Nursery Public Meeting lier.pdf

image001.png

ID oneAtlasPage 13 outline 042122 01 01. pg

Public Notice Electronic Mail

In accordance with the procedures in the City of Albuquerque's (COA) Integrated Development Ordinance (IDO) subsection 14-16-6-4(K) Public Notice, we are notifying you as a Neighborhood Association Representative of an application for an Environmental Planning Commission (EPC) public hearing to review a **Site Plan** for an **Extraordinary Facility** at the **Rio Grande Tree Nursery Tract** also known as the **TNT** (legal description: TRACT A-1-B REVISED PLAT OF TRACTS A-1 A-2 B-1 & B-2 CANDELARIA FARM AREA BEING LANDS OF CREDIT CORP & ALL FAITHS RECEIVING HONIE INC) at the Candelaria Nature Preserve (CNP), addressed 2901 CANDELARIA RD NW.

The EPC public hearing for this request is anticipated to be on July 21, 2022 at 8:40am. Due to the COVID-19 health emergency, this meeting will likely be a public Zoom video conference. Instructions to join the meeting will be located on the EPC Agenda, which is posted one week prior to the hearing date here: https://www.cabq.gov/planning/boards-commissions/environmental-planning-commission/epc-agendas-reports-minutes. In accordance with IDO subsection 14-16-6-4(C), a Neighborhood Association must respond within 15 days of this notice if a separate neighborhood meeting is requested, and then must schedule the meeting within 30 days unless an earlier date is agreed upon. The Parks and Recreation Department Open Space Division, the property owner and applicant, is offering all interested parties a pre-planned earlier meeting date in advance of the EPC public hearing by hosting a virtual public meeting on May 4th, 2022 (see attached flier).

For more information about the CNP and the CNP Resource Management Plan, please visit: https://www.cabq.gov/candelaria-nature-preserve. For more information about this project including information about proposed buildings, landscape areas, access, and circulation, please view the Tree Nursery Tract presentation from Meeting 2: https://www.cabq.gov/parksandrecreation/documents/tnt_public-meeting-2-presentation-2-3-22.pdf.

The *application* for the EPC Site Plan is expected to be submitted on June 9, 2022, and will then become public record. Anyone may ask to review the application materials by contacting the Planning Department at devhelp@cabq.gov or call 505-924-3857 (choose Option 1) and speaking with the EPC case planner regarding the EPC application, staff analysis, or report for this project.

In accordance with IDO subsection 6-4(L), a City-sponsored facilitated meeting may be requested to resolve conflicts. For more information, please review the City's Legal

Department's Alternative Dispute Resolution (ADR) mediator's webpage: https://www.cabq.gov/legal/adr/alternative-dispute-resolution

At any time, you may contact myself with the Parks and Recreation Department or Colleen McRoberts, Open Space Superintendent, at cmcroberts@cabq.gov with any specific questions or concerns about the property or project.

Sincerely,



CHER L SOMERFELDT
senior planner
o 5 5 6 5363
e csomerfeldt cabq gov
cab .gov par sand recreation

CITY OF ALBUQUERQUE

Parks and Recreation Department
Open Space Division



April 21, 2022

Dear Property Owner,

In accordance with the procedures in the City of Albuquerque's (COA) Integrated Development Ordinance (IDO) subsection 14-16-6-4(K) Public Notice, we are notifying you as a nearby Property of the Rio Grande Tree Nursery Tract also known as the TNT (legal description: TRACT A-1-B REVISED PLAT OF TRACTS A-1 A-2 B-1 & B-2 CANDELARIA FARM AREA BEING LANDS OF CREDIT CORP & ALL FAITHS RECEIVING HONIE INC) at the Candelaria Nature Preserve (CNP), addressed 2901 CANDELARIA RD NW, of an application for an Environmental Planning Commission (EPC) public hearing to review a Site Plan for an Extraordinary Facility.

The EPC public hearing for this request is anticipated to be on July 21, 2022 at 8:40am. Due to the COVID-19 health emergency, this meeting will likely be a public Zoom video conference. Instructions to join the meeting will be located on the EPC Agenda, which is posted one week prior to the hearing date here: https://www.cabq.gov/planning/boards-commissions/environmental-planning-commission/epc-agendas-reports-minutes

In advance of the EPC public hearing above, the Open Space Division of the City of Albuquerque Parks and Recreation Department (the property owner and applicant) is hosting a **virtual public meeting** on **May 4th**, **2022** that all are invited to attend to discuss the project. Information about this meeting is attached and can be found at https://www.cabq.gov/candelaria-nature-preserve.

You may contact the Parks and Recreation Department Open Space Division with any specific questions or concerns about the property or project via Colleen McRoberts, Open Space Superintendent, at cmcroberts@cabq.gov. For more information about the CNP, and the CNP Resource Management Plan, please visit: https://www.cabq.gov/candelaria-nature-preserve. For more information about this project including information about proposed buildings, landscape areas, access, and circulation, please view the Tree Nursery Tract presentation from Meeting 2: https://www.cabq.gov/parksandrecreation/documents/tnt_public-meeting-2-presentation-2-3-22.pdf.

The application for the EPC Site Plan is expected to be submitted on June 9, 2022, and will then become public record. Anyone may ask to review the application materials by contacting the Planning Department at devhelp@cabq.gov or call 505-924-3857 (choose Option 1) and speaking with the EPC case planner regarding the EPC application, staff analysis, or report for this project.

In accordance with IDO subsection 6-4(L), a City-sponsored facilitated meeting to resolve conflicts may be requested. For more information, please review the City's Legal Department's Alternative Dispute Resolution (ADR) mediator's webpage: https://www.cabq.gov/legal/adr/alternative-dispute-resolution

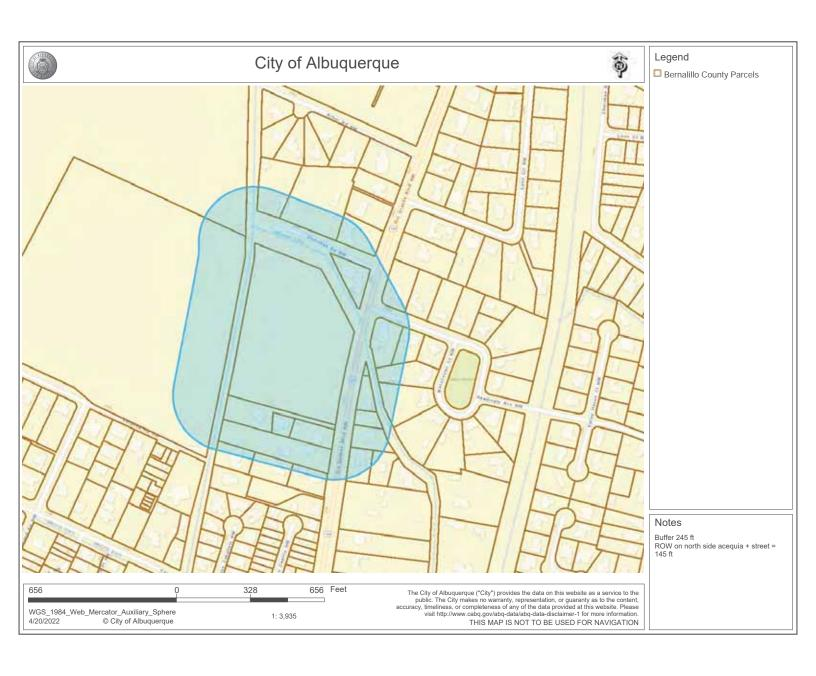
Sincerely, City of Albuquerque Parks and Recreation Department Open Space Division

PO Box 1293

Albuquerque

NM 87103

www.cabq.gov



			0.7.10			HJJCJJCU	Calculated
Owner SILVER CHARLES M & MILLER BRIAN N	Owner Address 160 PASEO DE	Owner Address 2 CORRALES NM	3227 RIO GRANDE	SITUS Address 2 ALBUQUERQUE	Legal Description	Acreage	GIS Acres
TRUSTEES SILVER & MILLER RVT	CORRALES 3219	87048-9573	BLVD NW 3219 MANCHESTER CT	NM 87107	ALVARADO GARDENS UNIT NO 3 TRACT 34 A	0.55	0.66337077
SANCHEZ ERNEST G & CYNTHIA A	MANCHESTER CT	87107-3016 ALBUQUERQUE NM	NW	NM 87107 ALBUQUERQUE	* 014 VALLEY HAVEN SUBDIVISION	0.56	0.5533664
EWING STEVEN C & CORI SIMMS VANGILS FRIEDJE & MCCABE DANA HOLLY	BLVD NW 2437 CHEROKEE	87107 ALBUQUERQUE NM	BLVD NW 2437 CHEROKEE RD	NM 87107 ALBUQUERQUE	ELY PORTION LT 242 ALVARADO GARDENS UNIT NO.3 SWLY PORTION OF LOTS 239 & 240 ALVARADO GARDEN		0.52243814
TRUSTEES VANGILS & MCCABE LVT	RD NW	87107-3003	NW 2324 HEADINGLY AVE	NM 87107	NO 3	0.83	0.81274412
ROMERO GERALD E & ELIZABETH	AVE NW	87107-3073 ALBUQUERQUE NM	NW	NM 87107 ALBUQUERQUE	* 016 VALLEY HAVEN SUBDIVISION	0.36	0.34545119
VALENCIA DONALD & YVONNE MAY	BLVD NW	87107 ALBUQUERQUE NM	BLVD NW	NM 87107 ALBUQUERQUE	MAP 34TR 119A1B LOT 196 EXCEPT PORTION TO RIO GRANDE BLVD REPLAT	0.29	0.21446371
GUTIERREZ JOHN R & CONNIE L	BLVD NW 7008 HARTFORD	87107 ALBUQUERQUE NM	BLVD NW 3224 RIO GRANDE	NM 87107 ALBUQUERQUE	OF ALVARADO GARDENS ADD N TR B LAND DIVISION OF MRS PAUL TORRES REPL N50FT	0.35	0.41984403
VALENCIA PAUL HENRY	PL NW	87114	BLVD NW	NM 87107	LT 1 BOULEVARD VIEW ADD &	0.367	0.36671625
WORDEN BRUCE K & PLOWITZ-WORDEN KATHRYN A	3213 RIO GRANDE BLVD NW	ALBUQUERQUE NM 87107-3031	3213 RIO GRANDE BLVD NW	ALBUQUERQUE 87107	LT 33-D PLAT OF LOTS 33-D, 33-E & 33-F ALVARADO GARDENSADDITION UNIT 3 CONT .3969 AC	0.3969	0.3969169
SHELKIN PETE & GRONER BEVERLY	BLVD NW A	ALBUQUERQUE NM 87107-3032 ALBUQUERQUE NM	BLVD NW A	ALBUQUERQUE NM 87107 ALBUQUERQUE	LT 2B1 PLAT OF LTS 2A1, 2B1 & 2B2 BOULEVARDVIEW SUBD CONT 14,171 SF OR 0.3253 AC	0.3253	0.32510542
KITTS JAMES C & MARILYN K	BLVD NW	87107 ALBUQUERQUE NM	BLVD NW	NM 87107 ALBUQUERQUE	* 034 ALVARADO GDNS NO 3 S1/2 OF LOT 34	1.21	1.17786551
CATBAGAN DEAN M	BLVD NW 3215	87107	BLVD NW 3215 MANCHESTER CT	NM 87107	* 001 VALLEY HAVEN SUBD	0.5	0.54794795
SMITH WILLIAM F & MASSARSKY TARA M	MANCHESTER CT		NW 2325 HEADINGLY AVE	NM 87107	* 013 VALLEY HAVEN SUBD	0.65	0.73276929
LUCERO ROBERT V GALICKI ALAN MICHAEL & MCBRIDE MARTA CO-	AVE NW	87107-3012	NW	NM 87107 ALBUQUERQUE	* 002 VALLEY HAVEN SUBD LOT 240 EXC SW COR & ALL OF LOT 241 & POR OF 239	0.5	0.49277024
TRUSTEES GALICKI RVT	NW	1213	NW	NM 87107	242 243 244 246 & 247 ALV	1.43	1.68540988
ARAGON ANTONETTE F	BLVD NW	ALBUQUERQUE NM 87107-3032	BLVD NW	ALBUQUERQUE NM 87107	TR A LAND DIVISION OF MRS PAUL TORRES REPL N50FT LT 1 BOULEVARD VIEW ADD &	0.175	0.17490815
ROMERO TRANCITO E & DOROTHY L	BLVD NW 3225 1/2 RIO	ALBUQUERQUE NM 87107 ALBUQUERQUE NM	BLVD NW 3225 5 RIO GRANDE	ALBUQUERQUE NM 87107 ALBUQUERQUE	* 017 VALLEY HAVEN SUBDIVISION	0.39	0.50622977
CARRILLO GILBERT D & ELIZABETH B	GRANDE BLVD NW 1109 EL		BLVD NW	NM 87107	ALVARADO GARDENS UNIT 3 TR 34 B2	0.26	0.18199799
CORDOVA ROBERT M	ALHAMBRA CIR NW	ALBUQUERQUE NM 87107-6337	3209 RIO GRANDE BLVD NW	ALBUQUERQUE 87107	LT 33-F PLAT OF LOTS 33-D, 33-E & 33-F ALVARADO GARDENSADDITION UNIT 3 CONT .3947 AC	0.3947	0.39474716
CORDOVA ROBERT J	6191 DEERGRASS CIR NW	ALBUQUERQUE NM 87120-1245	3211 RIO GRANDE BLVD NW	ALBUQUERQUE 87107	LT 33-E PLAT OF LOTS 33-D, 33-E & 33-F ALVARADO GARDENSADDITION UNIT 3 CONT .4221 AC	0.4221	0.42211015
SMITH THERESA R & ANTHONY P & HELMICK		ALBUQUERQUE NM		ALBUQUERQUE			
TERI A & PARELLO ANTHONY P & ETAL	BLVD NW 3216 RIO GRANDE	87107-3031 ALBUQUERQUE NM	BLVD NW 3216 RIO GRANDE	NM 87107 ALBUQUERQUE	TR 34B1 ALVARADO GDNS NO 3 LT 2A1 PLAT OF LTS 2A1, 2B1 & 2B2 BOULEVARDVIEW	0.46	0.38243925
SANTIAGO ANDRES	BLVD NW	87107	BLVD NW	NM 87107	SUBD CONT 14,699 SF OR 0.3374 AC	0.3374	0.34587316





City of Albuquerque Open Space Division

RIO GRANDE TREE NURSERY PUBLIC MEETING

Project: Rio Grande Tree Nursery

Property Description/Address: 3301 Rio Grande Blvd NW

Meeting Date/Time: Wednesday, May 4, 2022, 5:30-6:30 pm

Meeting Location: Zoom

Applicant: City of Albuquerque Open Space Division of the Parks and Recreation Department

Neighborhood Associations/Interested Parties: Alvarado Gardens Neighborhood Association, Trail Watch Volunteer, Friends of Candelaria Nature Preserve, Rio Grande Return, Rio Grande Nature Center State Park, Open Space Volunteer, OSAB, Open Space Alliance, Thomas Village

MRWM Landscape Architects, design consultant: led meeting and recorded notes

Background Meeting/Summary:

This meeting was held to review the site design for the Rio Grande Tree Nursery Open Space to be heard by the EPC following application to be submitted on June 8, 2022. A presentation by the Open Space Superintendent and landscape architectural design consultants reviewed the history and current status of the Rio Grande Tree Nursery and its relationship to the Candelaria Nature Preserve and the impetus for the current application. The public process with the adjacent neighbors leading to this meeting was also discussed and initial concerns shared.

Outcome:

The neighborhood residents expressed appreciation towards the City and design consultants for listening to their concerns throughout the design process and working with them to come up with a plan that worked for all of the nearest residents while still offering a beautiful and valuable public resource to the larger community.

Meeting Specifics:

1. Introductions

- a. Colleen Langan-McRoberts Open Space Superintendent
- b. Greg Miller Principal Landscape Architect at MRWM Landscape Architects
- c. Kristina Werenko Associate Landscape Architect at MRWM Landscape Architects

2. Location & Context

- a. Rio Grande Tree Nursery is owned by the City of Albuquerque and operated by the Parks and Recreation Open Space Division. It is approximately 6.5 acres.
- **b.** The Duranes Lateral, a popular place for neighborhood residents to walk, runs along the west border of the property. The Campbell Ditch traces the north boundary of the parcel.
- c. The property has served as a nursery for the Parks and Rec Dept where new tree species were planted to see how they would do in parks. The other half was formerly used as a storage lot for green waste and shredded wood chips for playgrounds. The tree field remains, but there will no longer be dumping or material storage on the property.
- d. The property is located adjacent to the City of Albuquerque's Candelaria Nature Preserve (CNP). The CNP Resource Management Plan identified the Rio Grande Tree Nursery as a preferred location for public access to the preserve, including an accessible route to newly designed wildlife viewing platforms and a parking lot of approximately 30 spaces.

3. Proposed Program & Site Uses

a. Public Uses

- i. Accessible connection to a pedestrian bridge over the Duranes Lateral to wildlife viewing areas and the Candelaria Nature Preserve North Tract.
- ii. Open-Air Education center for hands-on demonstrations and workshops to support research, restoration and operations of the Rio Grande Tree Nursery and Candelaria Nature Preserve. The flexible open space will accommodate small groups in various engagement opportunities.
- iii. To accommodate small groups, the plans include group gathering areas with shade, seating, and interpretive signage. Pedestrian pathways connect gathering areas, horticultural use areas and site entries.

b. Horticultural & Propagation Uses

- i. Arboretum and tree field
- ii. Restoration seed planting source field
- iii. NM ecozone research plantings
- iv. Meadow for seed sourcing
- v. The exact horticultural uses will be determined at a later date, but some additional proposals currently under consideration include:
 - 1. Climate ready tree field
 - 2. Heritage orchard
 - 3. Cottonwood genotype research grove

c. Circulation & Operational Uses

- i. Parking for approx. thirty automobiles including paved accessible spaces.
- ii. No-idle parking for two school buses
- iii. Screened and secured operations yard for equipment & materials
- iv. Perimeter berms with vegetative screening
- v. Time-locked vehicle and pedestrian gates
- vi. Public restroom

4. Original Design Concepts

- a. Leading up to today's meeting the City and design consultants went through a community design process including three public meetings, both on site and on Zoom, with the residents whose property directly abuts the Open Space. The community was presented with five original concepts and asked to complete a survey and provide comments on the designs. There was strong consensus on locating parking and circulation towards the middle of the property.
- b. The community feedback led to two new design concepts with parking and circulation centered on the property and clear direction in terms of desiring the parcel to remain fully fenced, be locked at night, include vegetative screening for the neighbors and limit the use of large machinery on the property. The two new concepts varied mostly in the location of the storge and operations yard and public restroom as well as formal vs. informal public spaces.
- c. Community feedback on the two design concepts focused on the location of the storage and operations yard and the restroom. The final design concept addresses this feedback and attempts to accommodate all resident's wishes by locating the operations yard and restroom towards the back middle of the property. The storage yard will be screened by a coyote fence at a minimum.

5. Precedent Images (Look and Feel Images)

- a. A Working Open Space informal, volunteers present, flood irrigated
- b. Parking & Circulation gravel/permeable/ treed/landscaped
- c. Shade, Fencing & Open-Air Education Center
 - The Open-Air Education Center is not a building. At the most, a solid roof shade structure will be included as well as flexible space for different projects and workshops.

d. Public Restroom

- i. It may be plumbed or a composting toilet. A plumbed toilet is very expensive. If that's the route that is decided on, a temporary restroom may be necessary until funding can be obtained for the plumbed building.
- ii. Exterior of restroom building may be customized and styled to fit the context
- e. Community Meadow and GSI Features
 - i. Demonstration quality stormwater management that makes the site selfsufficient in terms of managing the storm water that falls on it. This is also another educational opportunity.

6. Refined Concept Features

- a. Entry plaza between the parking and the CNP where people can gather before heading over the lateral.
- **b.** Accessible path and bridge to the wildlife viewing platform at CNP.
- c. Time-locked vehicle and pedestrian gates.

- d. Public restroom tucked into corner of operations yard. It is accessible and near parking.
- e. Community meadow light public use and seed sourcing
- f. Bus parking (2 spaces).
- g. Gravel parking lot 29 spaces plus 3 paved accessible spaces.
- h. Shade structures.
- i. Open-air education & research center.
- j. Buffer berms and ecozone research plantings.
- **k**. Proposed heritage orchard.
- I. Maintenance access to fields.
- m. Arboretum walking path.
- **n.** Proposed genotype cottonwood study field.
- **o**. Interpretive node.
- p. Arboretum and climate ready tree research field.
- q. Restoration seed source field
- r. Maintenance and operations yard screened by a coyote fence
- s. Interconnected looped, accessible paths that allow for a variety of exploration and walking distances.
- t. Lighting is not proposed at this time.
- **u**. There will be
 - NO OFF-SITE DUMPING
 - NO OFF-SITE GREEN WASTE STORAGE
 - NO OFF-SITE TRANSFER STATION OPERATIONS
 - NO STORAGE OF LARGE EQUIPMENT
 - NO IDLING BUSES
 - FREE PARKING

7. Concept Sketch

a. A birds-eye-view sketch aims to show that though the plan makes it seem like there are quite a few elements incorporated into the site, it will really have a light, minimal footprint and will remain largely open, natural-feeling, and informal.

8. Next Steps

- a. Public comments will be collected via Candelariafeedback@cabq.gov until June 8th
- **b.** The City is aiming to present at the July 21, 2022 Environmental Planning Commission (EPC) meeting

9. Questions/Comments from Meeting Participants

- a. Will the Pedestrian Pathways be within the Tree Nursery Tract only, or will any of them extend into the rest of the Preserve?
 - i. Only within the tree nursery tract.
- b. Will group gathering areas need to be reserved?
 - i. The Open Space will be open to the general public during normal operation hours
 - ii. Events will require registration to limit the size.
- c. Will there be a charge to park?
 - i. No

- d. What will the fence along the Duranes Lateral be made of? How big is the gate that will be on the Lateral?
 - i. For now, the existing fence will be repaired and reinforced.
 - ii. A new fence would be a non-opaque metal fence.
 - iii. Gate will be wide enough to accommodate mobility devices.
- e. How will access be created for ADA compliance?
 - i. Accessibility is a primary design directive of this project.
 - ii. 3 paved accessible parking spaces
 - iii. Accessible paths
 - iv. Accessible bathroom
 - v. Accessible site furnishings
 - vi. Accessible gate openings
- f. Will there be drinking water?
 - i. Not at this time, but if a potable water source is located on the property, a drinking fountain and/or bottle-filling station will be considered.
- g. Will there be trash collection, dog poop collection?
 - There will be trash receptacles and dog waster stations with bags located throughout the Open Space. These will be emptied/re-stocked on a regular basis by Parks Management.
- h. Yes, the Duranes Lateral fence needs to be improved...I have seen where the chainlink fence has been pulled down/climbed over (possibly by vagrants).
- i. Also, leash policy needs to be posted if there is access from Duranes Lateral. A lot of people walk with loose dogs along the ditch.
- j. Will there be lighting?
 - i. There is not any plan to have lighting at this time. If in the future, a need for lighting arises, the issue will be reconsidered.
- k. Looks like the 100's of people who walked the ditch will get to see all the vehicles parked, the bathroom, the maintenance buildings. Seems those things should be moved to the Rio Grande side.
 - i. There will be new trees and other vegetation planted along the west boundary. The parking lot is mostly obscured by trees as well. The goal of the design is to improve the view from all directions.
- I. Perhaps some trees along the west side would address Ms. Wheeler's concern.
- m. Will the irrigation ditch along the west side still be utilized?
 - i. Yes it needs to be repaired and reinforced first. It may also serve to flood irrigation additional fields.
- n. Will there be signage at Rio Grande Blvd and at the ditch?
 - i. Yes, there will be directional and wayfinding signage identifying the property, the access the CNP and the parking availability.
 - ii. There will also be regulatory, educational, and interpretive signs in the Open Space.

- o. What kind of events will be allowed, music, weddings, similar events?
 - i. The events will be small-scale educational and volunteer-oriented events that support the mission of the CNP. The Open Space is not intended as a venue for live music, weddings, etc.
- p. Please get involved: Friends of Candelaria Nature Preserve: friendsofcandelarianaturepres@gmail.com Jeannie Allen, President All are welcome. Field-work every Friday, 2 hrs. 9:00-11:00 AM. Monthly Zoom meetings.
- q. How soon will the parking be available?
 - i. Hard to say first the plan needs to be approved by the EPC and funding needs to be obtained. Simple elements may be built later this year if process and funding are in place.
 - ii. Irrigation infrastructure will be one of the first things that needs to be done to support the other program elements
- r. Will OSA fund part of this?
 - i. Partner groups, volunteers, and residents are all vital to the implementation of a project like this.
- s. I am an early riser, so the beep beep beeps don't bother me, but I am aware of other neighbors that might want to sleep a bit more & follow neighborhood decibel maximum levels. Technically starting before 8 is not allowed?
 - i. It's possible that Parks Management crews may start before 8 am collecting trash and maintaining the grounds, but except during construction of the open space, large machinery will typically not be used.
- t. Are trees being planted now?
 - i. Open Space will not be planting trees until the irrigation infrastructure is in place. It's possible that the Forestry Division of Parks and Rec will plant some, but unlikely.
- u. Will there be any staff on site?
 - i. The City has funding for two new staff positions for CNP. They will be on site frequently.
- v. Can people who want to walk the ditches park here?
 - i. Yes, the Open Space will provide public access per the CNP Resource Management Plan to the preserve and by default the ditch bank trails.
 - ii. The hope is that this reduces parking on residential streets in the surrounding neighborhoods.
- w. Thank you for listening to our concerns and responding to them. This plan is beautiful. Good job.
- x. Thank you, Colleen, Greg, & Kristina
- y. Great well-designed plan. Thanks for taking so much feedback into consideration.
- z. Should be a great place to visit.
- aa. Will be an asset to the neighborhood.
- bb. Thanks, and good meeting!

MEETING ADJOURNED.

Names of Attendees:

- 1. Colleen Langan-McRoberts, City of Albuquerque Open Space Superintendent
- 2. Greg Miller, MRWM Landscape Architects
- 3. Kristina Werenko, MRWM Landscape Architects
- 4. Dave Simon, City of Albuquerque Parks & Recreation Department Director
- 5. Cheryl Somerfeldt, City of Albuquerque Open Space Senior Planner
- 6. Cori Ewing, Neighbors
- 7. Karen Raff
- 8. Diana Hunt, AGNA President
- 9. Dave Embry, Trail Watch Volunteer
- 10. Tish Morris
- 11. Friedje Van Gils, Cherokee Rd resident
- 12. Dana McCabe, Cherokee Rd resident
- 13. Lucy Silva, Alvarado Neighborhood
- 14. Sharon Miles
- 15. Jeannie Allen, President, Friends of Candelaria Nature Preserve
- 16. Cameron Weber, Rio Grande Return
- 17. Megan Baldridge, Campbell Rd resident
- 18. Doug Cheney, Trail Watch Volunteer
- 19. Linnea Hendrickson
- 20. Heather MacCurdy, Rio Grande Nature Center State Park
- 21. Anne Karlstrom, ditch walker
- 22. Susan Richards, Open Space Volunteer
- 23. Anne Michels, Veranda Rd resident
- 24. Bob Hymer, Veranda St resident
- 25. Taylor Bui, OSAB
- 26. Steve Glass, Open Space Alliance
- 27. Cai Buck, Thomas Village resident
- 28. Judi Stallings
- 29. James Lewis
- 30. David Wallwork
- 31. Liz Carillo
- 32. Denise Wheeler
- 33. Kim Zahm
- 34. Carolyn Siegel
- 35. Jonathan Siegel

SIGN POSTING AGREEMENT

REQUIREMENTS

POSTING SIGNS ANNOUNCING PUBLIC HEARINGS

All persons making application to the City under the requirements and procedures established by the City Zoning Code or Subdivision Ordinance are responsible for the posting and maintaining of one or more signs on the property which the application describes. Vacations of public rights-of-way (if the way has been in use) also require signs. Waterproof signs are provided at the time of application. If the application is mailed, you must still stop at the Development Services Front Counter to pick up the sign.

The applicant is responsible for ensuring that the signs remain posted throughout the 15-day period prior to public hearing. Failure to maintain the signs during this entire period may be cause for deferral or denial of the application. Replacement signs for those lost or damaged are available from the Development Services Front Counter at a charge of \$3.75 each.

1. LOCATION

- A. The sign shall be conspicuously located. It shall be located within twenty feet of the public sidewalk (or edge of public street). Staff may indicate a specific location.
- B. The face of the sign shall be parallel to the street, and the bottom of the sign shall be at least two feet from the ground.
- C. No barrier shall prevent a person from coming within five feet of the sign to read it.

2. NUMBER

- One sign shall be posted on each paved street frontage. Signs may be required on unpaved street frontages.
- B. If the land does not abut a public street, then, in addition to a sign placed on the property, a sign shall be placed on and at the edge of the public right-of-way of the nearest paved City street. Such a sign must direct readers toward the subject property by an arrow and an indication of distance.

3. PHYSICAL POSTING

- A. A heavy stake with two crossbars or a full plywood backing works best to keep the sign in place, especially during high winds.
- B. Large headed nails or staples are best for attaching signs to a post or backing; the sign tears out less easily.

4.	TIME					
Signs mu	ıst be po	osted from			To	
5.	REMO	OVAL				
	А. В.	The sign is not to The sign should			0	•
	to keep	the sign(s) poste				t Counter Staff. I understand (A) my are to be located. I am being given
			(Applican	t or Agent)		(Date)
l issued .	s	igns for this applic	,	(Date)		(Staff Member)
		DD (O IECT N	IIIMRED:		

CANDELARIA NATURE PRESERVE (CNP) – RIO GRANDE TREE NURSERY SITE PLAN – EPC FOR EXTRAORDINARY FACILITY PR-2020-004639, SI-2022-01097



SITE PLAN

Project #:	PR-2020-004639	Application #:	SI-2022-01097	
,				

This checklist will be used to verify the completeness of site plans submitted for review by the Planning Department. Because development proposals vary in type and scale, there may be submittal requirements that are not specified here. Also there may additional requirements if a site is located in CPO, HPO, and/or VPO or if located in DT-UC-MS or PT areas. See the IDO or AGIS for boundaries. Nonetheless, applicants are responsible for providing a complete submittal. Certification as specified below is required.

I CERTIFY THAT THE SUBMITTED SITE PLAN IS COMPLETE AND ACCURATE, AND THAT ALL APPLICABLE INFORMATION AS SPECIFIED IN THIS CHECKLIST IS PROVIDED. FURTHER, I UNDERSTAND THAT THIS APPLICATION IS BEING ACCEPTED PROVISIONALLY AND THAT INACCURATE AND/OR INCOMPLETE INFORMATION MAY RESULT IN THE SUBSEQUENT REJECTION OF THE APPLICATION OR IN

A DELAY OF ONE MONTH OR MORE IN THE DATE THE APPLICATION IS SCHEDULED FOR PUBLIC HEARING.

Changle Parks & Recreation Department

Applicant or Agent Signature / Date 06-08-2022

Site plan packets shall be composed of the following plan sheets (unless otherwise approved in writing prior to submittal by the Planning Department):

- 1. Site Plan (including utilities and easements)
- 2. Landscaping Plan
- 3. Grading and Drainage Plan
- 4. Utility Plan
- 5. Building and Structure Elevations
- 6. Previously approved Development Plan (if applicable)

The electronic format must be organized in the above manner.

The following checklist describes the minimum information necessary for each plan element. The Applicant must include all checklist items on their site plan drawings and confirm inclusion by checking off the items below. Non-applicable items must be labeled "N/A." Each non-applicable designation must be explained by notation on the Checklist.

NOTE: There may be addition information required if site is located with a CPO, VPO or HPO and/or any other special areas as defined by the IDO.

NOTE: If there requests for deviations (Section 14-16-6-4(O), they must be clearly labelled on the site plan (Sheet 1) as well as addressed in the application letter made with the submittal.

SHEET #1 - SITE PLAN

A. General Information

X 1. Date of drawing and/or last revision

X 2. Scale: 1.0 acre or less 1" = 10'

1.0 - 5.0 acres 1" = 20' Over 5 acres 1" = 50' Over 20 acres 1" = 100'

- X 3. Bar scale
- X 4. North arrow
- X 5. Legend
- X 6. Scaled vicinity map
- X 7. Property lines (clearly identify)
- N/A 8. Existing and proposed easements (identify each)
- N/A 9. Phases of development, if applicable

B. Proposed Development

1. Structural

- X A. Location of existing and proposed structures (distinguish between existing & proposed) and include any accessory structures
- X B. Square footage of each structure
- X C. Proposed use of each structure
- X D. Signs (freestanding) and other improvements
- X E. Walls, fences, and screening: indicate height, length, color and materials
- X F. Dimensions of all principal site elements or typical dimensions
- N/AG. Loading facilities
- N/AH. Site lighting (indicate height & fixture type)
- N/A I. Indicate structures within 20 feet of site
- N/A J. Elevation drawing of refuse container and enclosure, if applicable.
- X K. Existing zoning/land use of all abutting properties

2. Parking, Loading and Internal Circulation

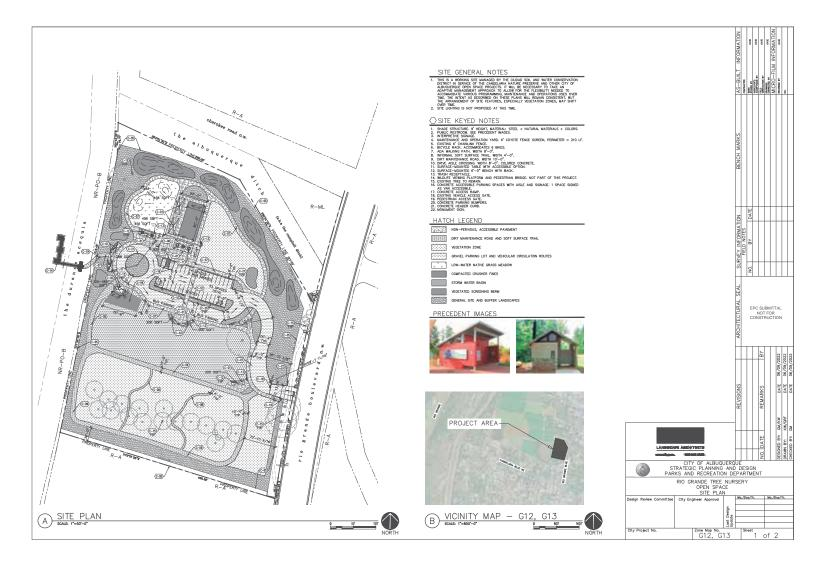
- X A. Parking layout with spaces numbered per aisle and totaled.
 - X 1. Location and typical dimensions, including motorcycle spaces, bicycle spaces, ADA accessible spaces, and compact spaces
 - <u>N/A</u> 2. Calculations: spaces required and proposed (include any reduction calculations) for motorcycle, bicycle, compact and ADA spaces
 - N/A 3. On street parking spaces
- X B. Bicycle parking & facilities
 - X 1. Bicycle racks location and detail
 - $\underline{N/A}$ 2. Other bicycle facilities, if applicable
- \underline{X} C. Vehicular Circulation (Refer to DPM and IDO)
 - $\underline{\underline{X}}$ 1. Ingress and egress locations, including width and curve radii dimensions
 - \overline{X} 2. Drive aisle locations, including width and curve radii dimensions
 - X 3. End aisle locations, including width and curve radii dimensions
 - N/A 4. Location & orientation of refuse enclosure, with dimensions
 - N/A 5. Loading, service area, and refuse service locations and dimensions
- X D. Pedestrian Circulation
 - X 1. Location and dimensions of all sidewalks and pedestrian paths (including ADA connection from ROW to building and from ADA parking to building)

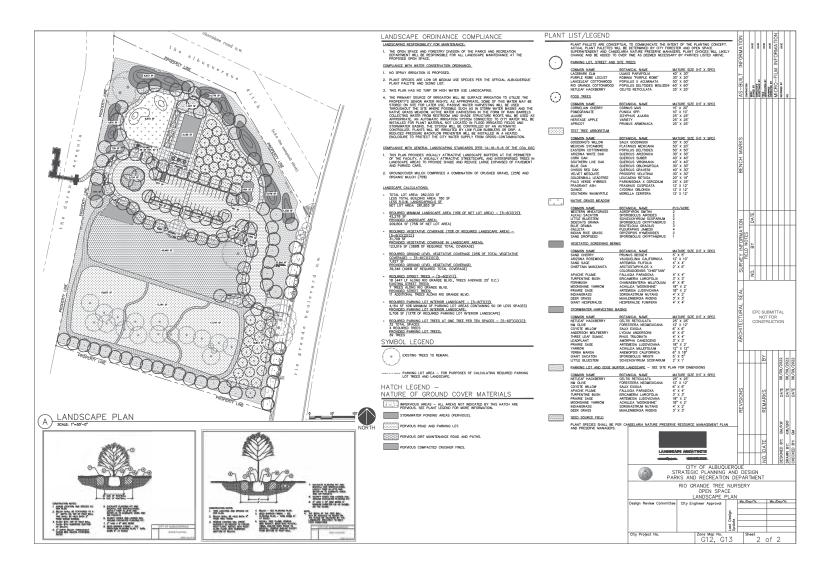
	$\frac{X}{X}$ 2. $\frac{2}{3}$.	Location and dimension of drive aisle crossings, including paving treatment Location and description of amenities, including patios, benches, tables, etc.
<u>N/A</u> E.	Off-Stree	et Loading Location and dimensions of all off-street loading areas
<u>N/A</u> F.	1.	Landscaped buffer area if drive-through lanes are adjacent to public R/W
3. Streets	and Circ	ulation
<u>N/A</u> A.	Locate an 1 2 3 4 5 6 7 8.	d identify adjacent public and private streets and alleys. Existing and proposed pavement widths, right-of-way widths and curve radii Identify existing and proposed turn lanes, deceleration lanes and similar features related to the functioning of the proposal, with dimensions Location of traffic signs and signals related to the functioning of the proposal Identify existing and proposed medians and median cuts Sidewalk widths and locations, existing and proposed Location of street lights Show and dimension clear sight triangle at each site access point Show location of all existing driveways fronting and near the subject site.
<u>N/A</u> B.	1.	ternate transportation facilities within site or adjacent to site Bikeways and bike-related facilities Pedestrian trails and linkages Transit facilities, including routes, bus bays and shelters existing or required
4. Phasin N/A A.	Proposed pro	phasing of improvements and provision for interim facilities. Indicate phasing plan, ocation and square footage of structures and associated improvements including parking and landscaping.
SHEET #2 -	LANDSC	CAPING PLAN
X X X N/A	 Bar Sca North A Propert Existing 	g and proposed easements onature of ground cover materials Impervious areas (pavement, sidewalks, slope pavings, curb and gutters, etc.)

X	7. Identify type, location and size of plantings (common and/or botanical names). X A. Existing, indicating whether it is to preserved or removed. X B. Proposed, to be established for general landscaping. X C. Proposed, to be established for screening/buffering.
<u>X</u>	8. Describe irrigation system – Phase I & II
	9. Planting Beds, indicating square footage of each bed
<u>N/A</u> 1	0. Turf Area - only 20% of landscaped area can be high water turf; provide square footage and
Y 1	percentage. 1. Perpensibility for Maintenance (statement)
	 Responsibility for Maintenance (statement) Landscaped area requirement; square footage and percent (specify clearly on plan)
<u>X</u> 1	3. Landscaped buffer areas provided; dimensions, label clearly that it is a landscape buffer, square
V 1	footage and percent (specify clearly on plan) 4. Planting or tree well detail.
	 Planting or tree well detail Street Trees (only trees from the Official Albuquerque Plant Palette and Sizing list or 8 inch
<u> </u>	caliper or larger will be counted)
<u>X</u> 1	6. Parking lot edges and interior – calculations, dimensions and locations including tree
X 1	requirements 7. Show Edge Buffer Landscaping (14-16-5-6(D)) – location, dimensions and plant material
	···
A separate grad	GRADING AND DRAINAGE PLAN ding and drainage report) must be submitted to the DRS Hydrology Section submitted to the DRS Hydrology Section a site plan (See DRWS Form).
A. Genera	I Information
	1. Scale - must be same as Sheet #1 - Site Plan
	2. Bar Scale
	3. North Arrow
	4. Property Lines 5. Existing and proposed easements
	6. Building footprints
	7. Location of Retaining walls
B. Gradino	Information
2. 0. 44	
	1. On the plan sheet, provide a narrative description of existing site topography, proposed
	grading improvements and topography within 100 feet of the site. 2. Indicate finished floor elevation and provide spot elevations for all corners of the site (existing
	and proposed) and points of maximum cut or fill exceeding 1 foot.
	3. Identify ponding areas, erosion and sediment control facilities.
	4. Cross Sections
	Provide cross section for all perimeter property lines where the grade change is greater than 4 feet at the point of the greatest grade change. Provide one additional cross section in each
	direction within no more than 100 feet of the reference point.

SHEET #4- UTILITY PLAN

B C D E F.	 Fire hydrant locations, existing and proposed. (or submit signed off Fire One Plan) Distribution lines Right-of-Way and easements, existing and proposed, on the property and adjacent to the boundaries, with identification of types and dimensions. Existing water, sewer, storm drainage facilities (public and/or private). Proposed water, sewer, storm drainage facilities (public and/or private) Existing electric lines both overhead and underground. Power Poles shown with dimensions to posed buildings and structures must be clearly shown.
SHEET #5 - BI	UILDING AND STRUCTURE ELEVATIONS
A. General Inf	ormation
	Scale Bar Scale
C.	Detailed Building Elevations for each facade
B. Building M	ounted Signage
	 Site location(s) Sign elevations to scale Dimensions, including height and width Sign face area - dimensions and square footage clearly indicated Lighting Materials and colors for sign face and structural elements. List the sign restrictions per the IDO





CANDELARIA NATURE PRESERVE (CNP) – RIO GRANDE TREE NURSERY SITE PLAN – EPC FOR EXTRAORDINARY FACILITY PR-2020-004639, SI-2022-01097



PRELIMINARY SURVEY



CANDELARIA NATURE PRESERVE (CNP) – RIO GRANDE TREE NURSERY SITE PLAN – EPC FOR EXTRAORDINARY FACILITY PR-2020-004639, SI-2022-01097



SENSITIVE LANDS ANALYSIS



City of Albuquerque – Planning Department 600 2nd Street NW, Suite 300 Albuquerque, NM 87102

June 7, 2022

Re: Sensitive Lands Analysis for Candelaria Nature Preserve, Rio Grande Tree Nursery Open Space Development

Dear City of Albuquerque Planning Department,

This letter and the attached graphic are to be considered with the EPC application for site design for the Candelaria Nature Preserve Rio Grande Tree Nursery Open Space development. The sensitive lands features that were identified on the Rio Grande Tree Nursery parcel from the list below are illustrated on the attached graphics.

Features	Present	Notes
Floodplains and flood	Χ	Flood Zone: X Protected by Levee. See attached graphic.
hazard areas		
Steep Slopes		None
Unstable Soils		None
Wetlands		None
Arroyos		None
Irrigation Facilities		There are acequias bordering the property on two sides,
(acequias)		but they are outside the property line.
Escarpment		None
Rock Outcroppings		None
Large Stands of	Χ	See attached graphic.
Mature Trees		
Archaeological Site		Survey will be complete within xx days.

The large stands of Siberian elms will remain, but that are not considered sensitive as they are an invasive species.

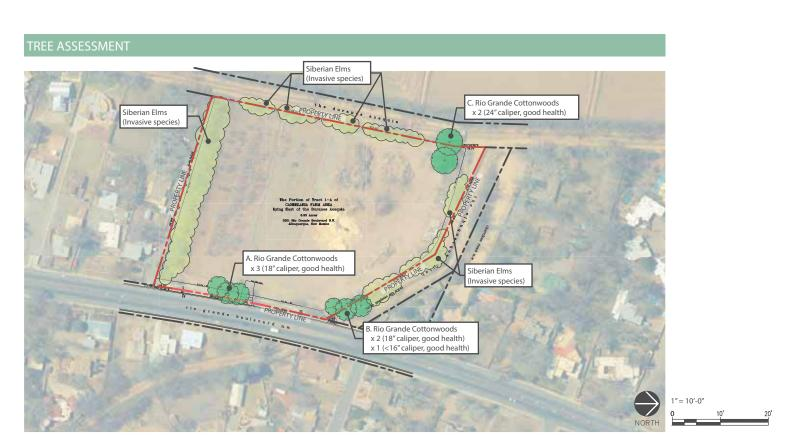
The large stands of Rio Grande cottonwood trees will remain and will be protected during construction. The following notes will be included on future construction documents to ensure their protection:

- 1. Contractor shall establish a root protection zone around each existing tree to remain. The root protection zone shall be an area defined by a radius extending outward from the trunk of the tree a distance of one linear foot for each inch diameter of the tree. The tree diameter shall be measured at breast height (4.5 feet above finish grade). Example: a 10 inch diameter tree will have a 10 foot radius root protection zone.
- 2. Contractor shall not store or drive equipment, vehicles or materials within the root protection zone.
- 3. Contractor shall protect existing roots from damage when working within the root protection zone. The contractor shall limit demolition or other construction activities within the root protection zone to the minimum disturbance required to complete construction.

- 4. Contractor shall not allow concrete trucks to clean chutes or dump excess concrete or any other cementitious products in any portion of the site. Contractor shall clean the waste of other cementitious materials from the surface and they shall not be turned under during final grading.
- 5. Contractor shall not trench within the dripline of existing trees. At locations where it is necessary to install lines or wire within the dripline of existing trees, the utility shall be installed by hand trenching or boring under tree roots.

Sincerely,

Kristina Werenko, ASLA, PLA kwerenko@mrwmla.com



SENSITIVE LANDS ANALYSIS

City of Albuquerque, Open Space Division Candelaria Nature Preserve - Rio Grande Tree Nursery





TREE ASSESSMENT



Cluster A: Rio Grande Cottonwoods (Populus deltoides wislizenii)



Cluster B: Rio Grande Cottonwoods (Populus deltoides wislizenii)



Cluster C: Rio Grande Cottonwoods (Populus deltoides wislizenii)





FLOOD ZONE



SENSITIVE LANDS ANALYSIS

City of Albuquerque, Open Space Division Candelaria Nature Preserve - Rio Grande Tree Nursery



